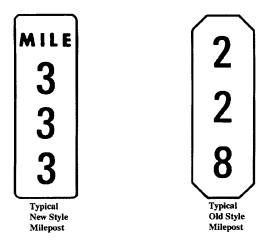
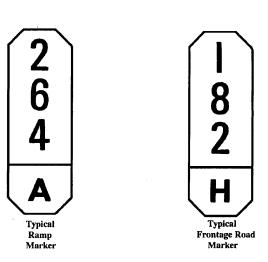
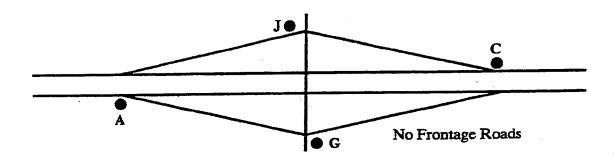
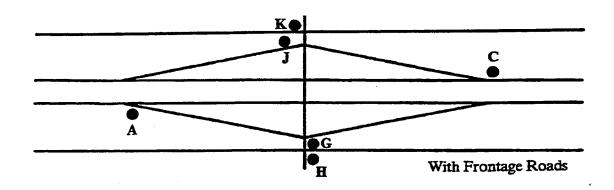
MARKERS AND MILEPOSTS

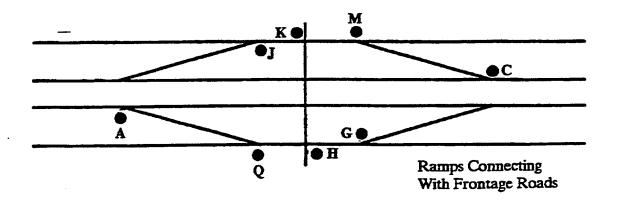


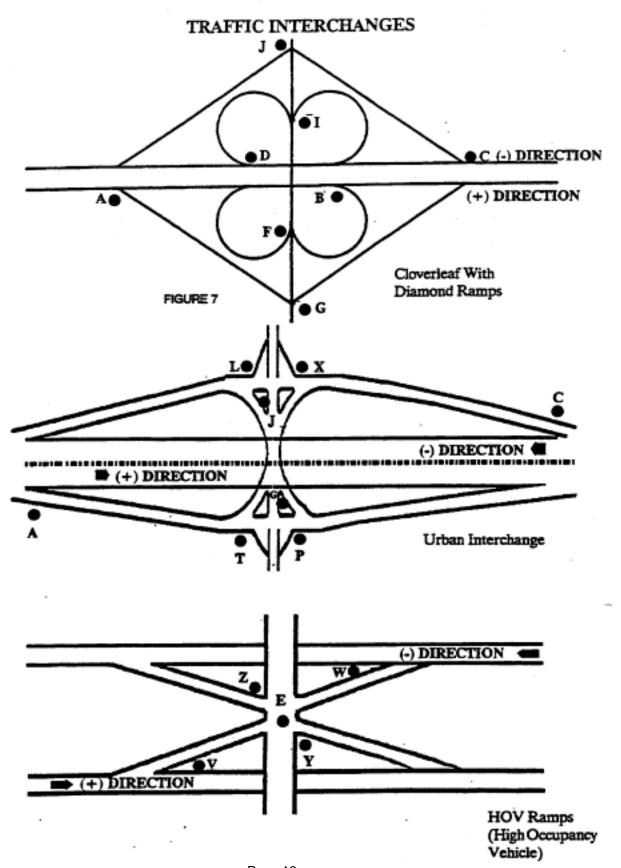


TRAFFIC INTERCHANGES



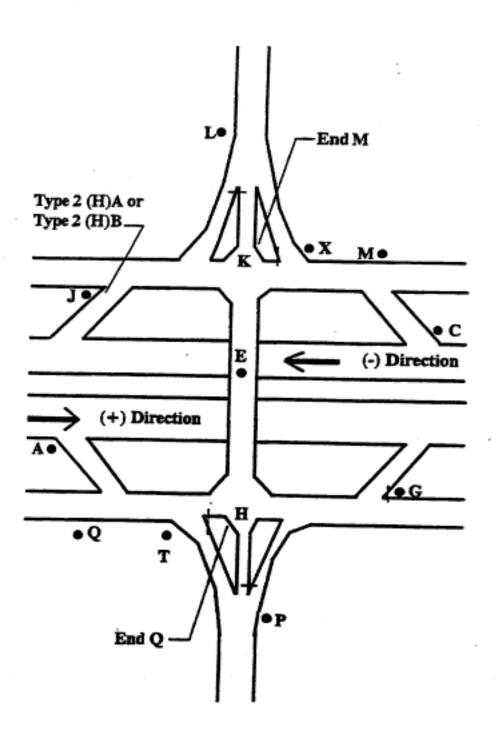






Page 13

OFF MAINLINE REFERENCE POINTS



OFF MAINLINE DEFINITIONS:

- A: Off ramp from roadway carrying traffic in plus* direction.
- B: Off loop from roadway carrying traffic in plus direction.
- C: Off ramp from roadway carrying traffic in minus* direction
- D: Off loop from roadway carrying traffic in minus direction.
- E: <u>Center point of x-road</u> at interchange or grade separation.
- F: On loop from x-road to roadway carrying traffic in plus direction.
- G: On ramp to roadway carrying traffic in <u>plus</u> direction.
- H: Reference point on plus side frontage road where it meets the x-road.
- I: On loop from x-road to roadway carrying traffic in minus direction.
- J: On ramp to roadway carrying traffic in minus direction.
- K: Reference point on minus side frontage road where it meets the x-road.
- L: <u>Connector</u> from x-road to frontage road or ramp in <u>minus</u> direction.
- M: <u>Intermediate point</u> on <u>minus</u> side of frontage road denoting a merge.
- P: <u>Connector</u> from x-road to frontage road or ramp in <u>plus</u> direction.
- Q: Intermediate point on plus side of frontage road denoting a merge.
- R: Rest area (Facilities and parking area) on plus side of roadway.
- S: Rest area (Facilities and parking area) on minus side of roadway.
- T: <u>Connector</u> from frontage road or ramp to X-road in plus direction.
- V: <u>HOV</u> off-ramp from roadway carrying traffic in plus direction.
- W: <u>HOV</u> off-ramp from roadway carrying traffic in minus direction.
- X: <u>Connector</u> from frontage road or ramp to X-road in minus direction.
- Y: <u>HOV</u> on-ramp to roadway carrying traffic in plus direction.
- Z: <u>HOV</u> on-ramp to roadway carrying traffic in minus direction.
- * "Plus" is direction of increasing milepost numbers.
 - "Minus" is direction of decreasing milepost numbers.